

Ulster County Main Streets: A Regional Approach

Ulster County Planning Department, 244 Fair Street, Kingston NY 12401

Why do we take a regional approach to Main Streets?

There are many different approaches to supporting these centers in our local economy. The goal of the Ulster County Main Streets approach is to develop a program that is based on our region's specific needs and support appropriate responses and strategies that are built and sustained from within our communities. It is also founded upon the idea that communities are stronger when they work together, share knowledge, leverage their resources, and think regionally to support their "competitive advantage."



What is the Main Streets Strategic Toolbox?

Any successful planning effort requires solid information as a basis for decision-making. The Toolbox includes resources to help your community create a strong, sustainable strategy for Main Street revitalization. For a full list of topics in the toolbox, please contact our staff at 845-340-3338 or visit our website at www.ulstercountyny.gov/planning.

Introducing the Main Street Strategic Toolbox

The Ulster County Main Street Program has developed a multi-faceted set of tools to help communities maintain successful and vibrant main streets as part of local economic development goals.

Combining models in New York and nationally with analysis of and direct experiences with Ulster County communities, the toolbox promotes strategic planning for communities that is locally-driven and carefully evaluates local assets, economic conditions, land use issues, regulatory responses, and the surrounding context to create a comprehensive main street strategy.



Ulster County Main Streets

Working with each community in Ulster County allows our "toolbox" to grow. As part of this Main Street work, we have helped communities form Main Street committees and new business associations, conduct business surveys, map community assets and goals, create visions, obtain funding for planning and development, sites, purchase public parkland and trails, and many other activities that focus awareness on the strategic importance of Main Street.

1. Asset-Based Planning: Taking Stock

An analysis of opportunities for Main Street revitalization includes identification of community assets ranging from buildings and sites to recreational and historic sites to the available talent in the community's workforce. It also involves discussion of existing land use regulations and plans, and discussion of opportunities for expansion, recruitment and retention based on regional economic and demographic trends.



Relevant Main Street Tools:

- Developing a Main Street Strategy: How to work as a team to pursue a plan.
- Asset-Based Planning Workbook: A hands-on guide to identifying your community's assets and working with others on a strategic plan.
- See link to our Toolbox for additional materials.



What kinds of tools are in the toolbox?

The tools fall into the following five categories:

- 1. Asset Based Planning
- 2. Community-Led Initiatives
- 3. Land Use and Design Analysis
- 4. Market and Economic Analysis
- 5. Targeted Development Initiatives



2. Community-led Initiatives:Building Local Capacity

community Long-term stakeholder involvement is necessary. It includes the initial understanding of assets and the establishment of a shared vision as well the commitment as for implementation. An involved stakeholder base provides support for regulatory change, can make a strong case for grants and other public investments, and will coalesce around a broader success (continued on page 5)

Ulster County's Assets and Economic Drivers

In Ulster County, where many of our communities and their commercial districts are more rural and much smaller than in other metropolitan areas, our regional toolbox is created to help address specific issues that need to be addressed in our area. To begin with, we need to ask:

- What are the **specific economic drivers** of our communities?
- How do we take **strategic advantage of these assets**?

Livable Communities

Livable communities attract residents and economic development through their level of quality of life, including places that:

- foster good schools, housing, healthy lifestyles, multi-modal transportation opportunities, and quality jobs;
- take a sustainable approach to environmental, cultural, and human resources;
- encourage a broad range of physical, cultural, social and economic opportunities; and
- take a context-sensitive approach to planning and development that help keep and make places special.

Many of our communities recognize and cultivate their "livability."

Farmers'
Markets are
increasingly
popular and
are
becoming
attractive
aspects in
many of our
centers



Kingston Farmers' Market

Opus 40—a cultural landscape that reflects Ulster County's unique combination of creativity and nature.

Historic Centers



Budget Travel deemed Saugerties one of the "10 coolest small towns in America" for its indie shops and feels-like-home quality.

Since 2000, the majority of Americans show a preference for living, working and recreating in "walkable communities." Ulster County's compact growth patterns protect the landscape from unnecessary sprawl and maintain the critical mass necessary for viable Main Streets. They also support face-to-face interaction, an active, pedestrian-oriented lifestyle and a greater "sense of place" for socially vibrant communities. Various surveys confirm that our historic and cultural resources,

including village centers, architecture, landscapes, historic sites, and an active cultural life are among the top attractions for visitors and residents.

Ulster County's Assets and Economic Drivers, continued

Open Space and Recreation



Open space resources and access to recreational opportunities are among the most sought-

after factors in tourism and quality-of-life surveys. The connections between vibrant Main Streets and the availability of these resources is important to maintain and cultivate.

Our work to create additional trails, parks, protected open spaces and recreational opportunities in Ulster County can also help our Main Street by linking the value of maintaining them and increasing access to them from our centers.

New Paltz Main Street benefits from the presence of the SUNY campus and its proximity to the magnificent Shawangunk Ridge.



Arts and Creative Industries

Ulster County has a high percentage of small businesses and creative workers. There is a big demand for "plug and play" facilities for these entrepreneurs, telecommuters, and many others whose depends on state-of-the-art communications and an innovative environment.

NYDailyNews.com DAILY®NEWS

High tech on the Hudson: Digital dynamos have turned Kingston into Brooklyn north

BY KAREN ANGEL DAILY NEWS WRITER

DAILT NEWS WRITER

Friday, December 17th 2010, 4:00 AM

Recommend 526 recommendations. Sign Up to see what your friends recommend.



Kingston is attracting a new generation of digital and creative workers who are looking for an affordable, urban lifestyle in the metropolitan region with a vibrant cultural community.

There are a number of specific economic drivers within our individual communities. Most fall into the categories of cultural and recreational attractions that propel tourism. Many are seasonal, such as skiing, fishing, hiking, water sports, pick-your-own farms; the numerous arts and cultural venues play a big role; other attractions include the close-knit social environment and small-town lifestyle of our communities. Much economic activity is supported by an increasingly large number of weekend residents. For all of our Main Streets, the key is to understand what the specific drivers are, identify the local and regional market, and work together as a community to use these assets.

(continued from page 2) rather than for individual businesses. This includes social networking and marketing tools.



Milton's Clean Sweep



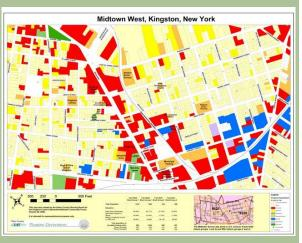
Relevant Main Street Tools:

- Asset-Based Planning
 Workbook: In addition to asset
 identification, this has a series of
 exercises to help develop
 community-led initiatives.
- Social Networking for Main Street: The uses of web-based technology to keep the community connected.

About Capacity Building

It is important to note that the local capacity building we do as part of building the Toolbox — in each of these five Toolbox categories — is done with the aim of building strong, inclusive, and sustainable (i.e., environmentally, socially, and economically sound) efforts that increase public participation in the process of local land use and economic development decision-making.

Building Community Capacity



Our land use and site analyses in Kingston, providing technical assistance to numerous community organizations, have supported significant momentum for revitalization in the three business districts of the city. Examples include:

- Rural Ulster Preservation Company: mapping and analytical support for obtaining a New York Main street grant
- Kingston Cares: technical support for and facilitation of two large public forums on quality of life in Midtown Kingston
- Healthy Kingston for Kids: mapping and transportation analyses to support Complete Streets and Safe Routes to Schools initiatives.
- King's Inn Design Charrette process by the Business Alliance of Kingston and visioning with downtown Kingston stakeholders to target specific design and development approaches.
- **Kingston Land Trust:** support for trails initiative and related community projects.
- Kingston Midtown Business Association: design guidelines adopted for Broadway.

See page 7 for examples of capacity building activities with Main Street and community groups throughout Ulster County.

3. Land Use and Design Analysis: The Groundwork

Providing communities with model legislation and planning tools—such as design guidelines, shared parking techniques and overlay districts—can help them lay the groundwork to support context-sensitive planning and development. In addition, we work closely with non-profit and community based organizations to help build their capacity to support local planning.

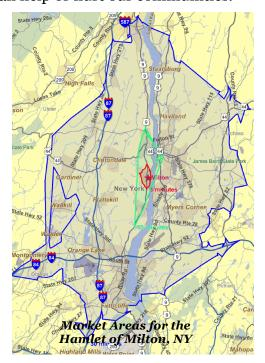


Relevant Main Street Tools:

- Design Guidelines for Main Street: establishing a shared idea of how alterations to properties and new developments fit in with community character.
- Supporting a Healthy Residential Mix: Broader ranges of housing types increase the vitality of Main Streets.
- Using Incentives and Streamlining Approvals: Incentives encourage creative and small businesses to grow.
- Creating an Attractive Setting:
 Design, scale and quality of buildings and streetscapes are key features of successful commercial districts.
- Building Placement and Features:
 Building orientation has a significant impact on how people use the street.
- Street Design and "Wayfinding": Pedestrian orientation, shared parking, traffic management, and coordinated signage help maximize foot traffic.
- Traditional Neighborhood Design: Lessons and best practices for time-tested principles of good design for compact, walkable communities.

4. Market and Economic Analysis: Informed Decisions

Making informed decisions for Main Street is necessary in a world where small businesses are competing with big boxes and corporations. The concept of a "managed" Main Street has been embraced by about 2000 business districts across the country based on the successful "Four-Point Approach" created by National Trust for Historic Preservation (see box on page 7). We consider that approach to be a foundation for the management of Main Street. Our Toolbox adds the elements of combining land-use and economic/ market analysis that relate to the specific changes occurring in our region so that we base our plans on clear strategies supported by an understanding of what can help or hurt our communities.



Relevant Main Street Tools:

- Cost/Benefit Analysis for Main Street: How to make well-informed decisions about types of businesses that support vitality.
- Market Analysis for Main Street: Understand the customer base and competition for business in your area.
- Creating a Destination Magnet: Land uses can work together can support an area's "competitive advantage."
- Identifying the Right Retail Mix: Concentrating and balancing uses can create a "critical mass" of activities.

The National Trust for Historic Preservation's "Four-Point

Approach": A well-rounded, managed Main Street is the key to these four points of organization, design, promotion and economic restructuring, which have been successful in communities across the country. Consulting their resources at www.preservationnation.org/main-street/ is a must.

5. Targeted Development Initiatives: Investing in Catalysts

Building Capacity on Main Streets in Ulster County

- Ellenville Village: technical support for NY Main Street grant
- **Highland Hamlet:** grant writing, hamlet planning, surveys, and mapping
- **Gardiner Hamlet:** mediation, mapping, organizing
- **Milton Hamlet:** NY Main Street grant sponsor, development concepts, park acquisition technical support.
- **City of Kingtson:** support for various community-based initiatives (see p. 5)
- Marbletown (Stone Ridge and High Falls): Main Street visioning, planning workshops
- **Pine Hill Hamlet:** Main Street/hamlet visioning/planning workshops
- **Phoenicia Hamlet:** community organizing and post-flood assistance.
- **Port Ewen Hamlet:** NY Main Street grant sponsor, community organizing
- Rosendale Village: technical support for market analysis
- Woodstock Village: business association support



Relevant Main Street Tools:

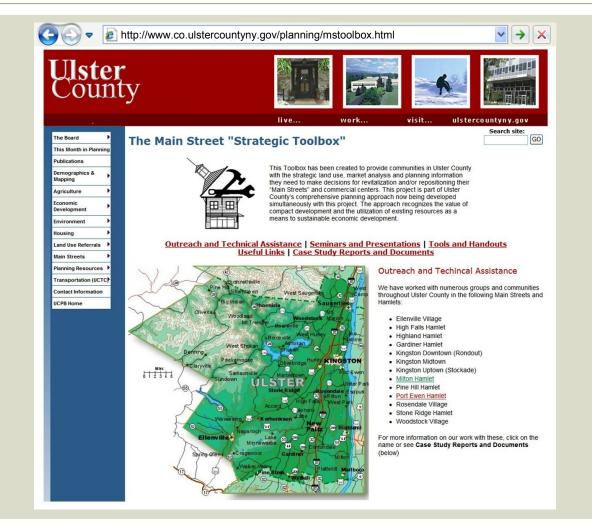
Case studies and best practices from Ulster County and elsewhere will be posted on the Toolbox.

Using strategic tools such as those listed above (and others, as noted on page 2) can help communities make development decisions that will support long-term vitality.



The montage above imagines what the existing center of Milton's Main Street (below) could become if contextual infill development were developed.





Some Useful Main Street Links:

see our website for additional links

New York Main Street Program: www.dhcr.state.ny.us/Programs/NYMainStreet/

National Main Street Center, a program of the National Trust for Historic Preservation: www.preservationnation.org/main-street/

Center for Community and Economic Development, a program of the University of Wisconsin Extension in Madison, WI: www.uwex.edu/ces/cced/

Project for Public Spaces, a nonprofit planning, design and educational organization dedicated to helping people create and sustain public spaces that build stronger communities:

www.pps.org



The Main Street Strategic Toolbox was supported by an initial grant from the New York State Department of State. Fairweather Consulting and Ulster County Planning

Department staff provided content. See our web pages for additional Planning Guides.

For more information, contact:
Ulster County Planning Board
Box 1800
244 Fair Street
Kingston, NY, 12401
Phone: (845) 340-3340
Fax: (845) 340-3429
www.ulstercountyny.gov/planning